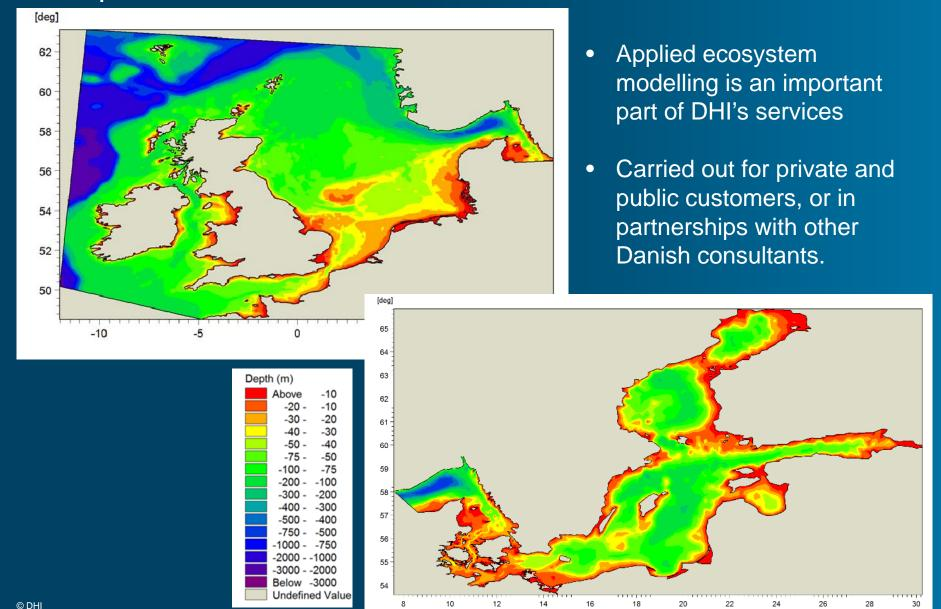
FerryBox data in ecosystem modelling

Rikke Margrethe Closter and Anders Christian Erichsen rmc@dhigroup.com



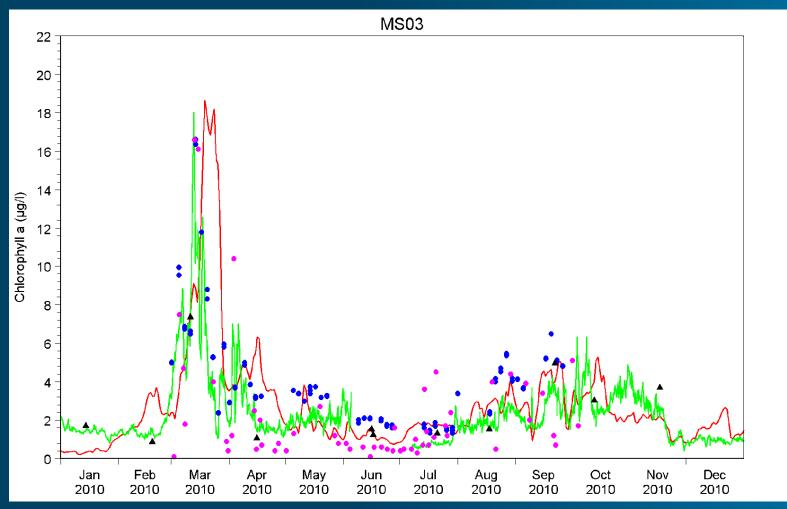


Examples of model domains - Baltic Sea and North Sea





Do different types of measurements tell the same story?



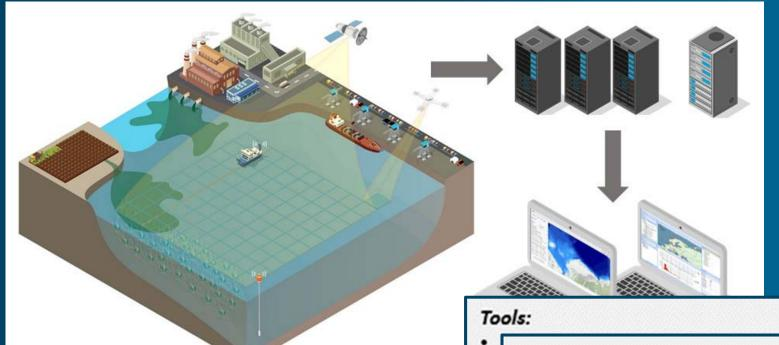
The ecosystem models rely on high quality data. Improves the real-time description and predictions of the marine environment, and thus the information basis for management.

Model (5 m)
Probe (1.7 m)
FerryBox, Alg@line (4-5 m)
Measurements (5 m)
Earth Observation, MERIS

SeaStatus



Innovative Technologies for Quantification of Sea Status



The SeaStatus project exploits the potential of combining the increasing amount of new environmental data-rich sources like on-line sensors, remote sensing and ferry-box data with ecosystem knowledge and modelling.

Products:

- Services:
- Methodology for introducing uncertainty
- Recommendations on methods for specific
 - use-cases
- EIA aligned with new directive
- Intelligent ecosystem management

Thank you!

Partners



















Miljø- og Fødevareministeriet Styrelsen for Vand- og Naturforvaltn



